

Needham-Wellesley I-95 Add-A-Lane

Newton Board of Aldermen

June 18, 2015





Agenda

- Welcome and introductions
- Project Overview and Goals
- Current Work
- The View Ahead
- Keeping informed during construction



Project Goals and Overview



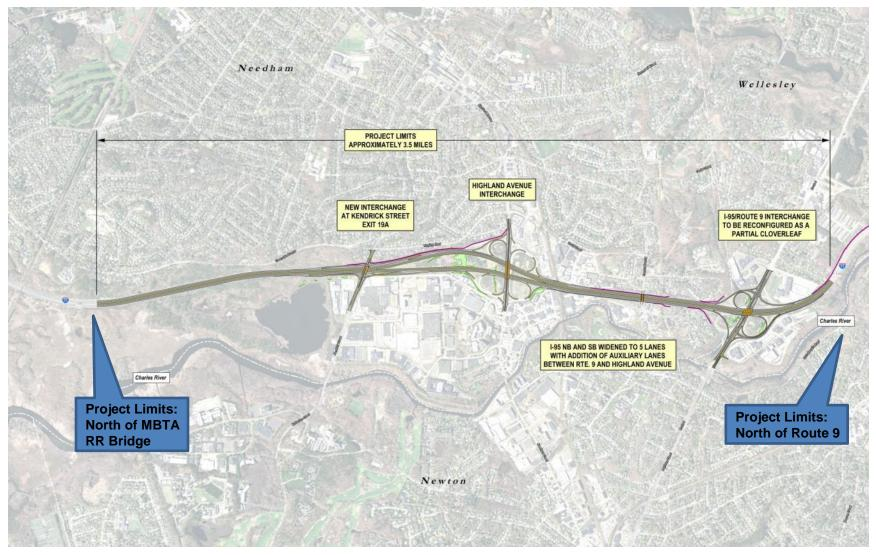


Project Status

- Project awarded to Barletta Heavy Division
- Construction started in January, 2015
- Project currently in stage 1 of 5.
- Focus on:
 - Widening Kendrick Street Bridge
 - Start construction of Highland Avenue Bridge
 - Start construction at Route 9 interchange
 - Removal of disused railroad bridge now complete

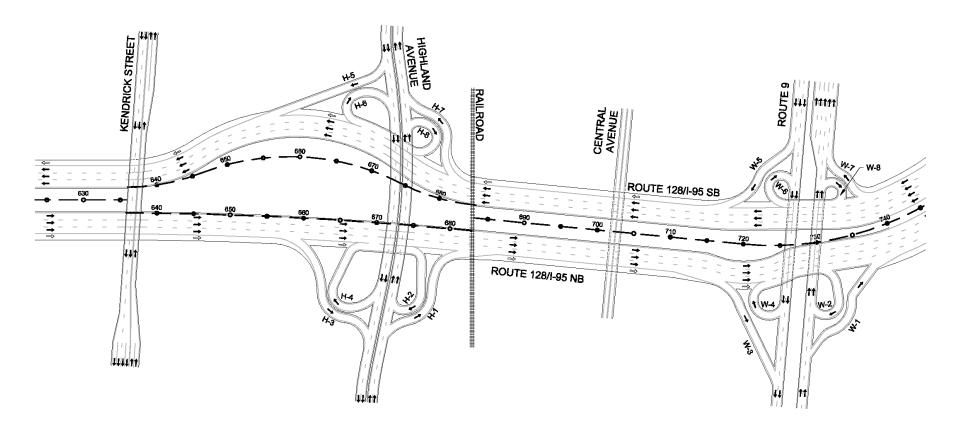


Project Limits



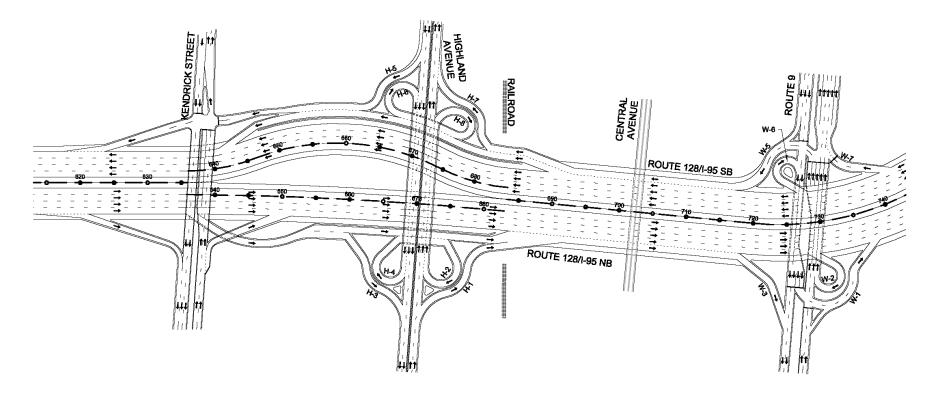


Existing Lane Configuration





Completed Configuration






Project Goals

- Improve safety and functionality of I-95:
 - Widen mainline highway to add one travel lane in each direction
 - Restore breakdown lane
 - Upgrade interchanges at Route 9 and Highland Avenue to:
 - Decrease congestion
 - Pull vehicles back to the mainline



Project Components - I


- Travel lane and shoulder along the median
- New interchange at Kendrick Street
- Collector/distributor roads connecting Kendrick Street and Highland Avenue
- Route 9 and Highland Avenue interchanges





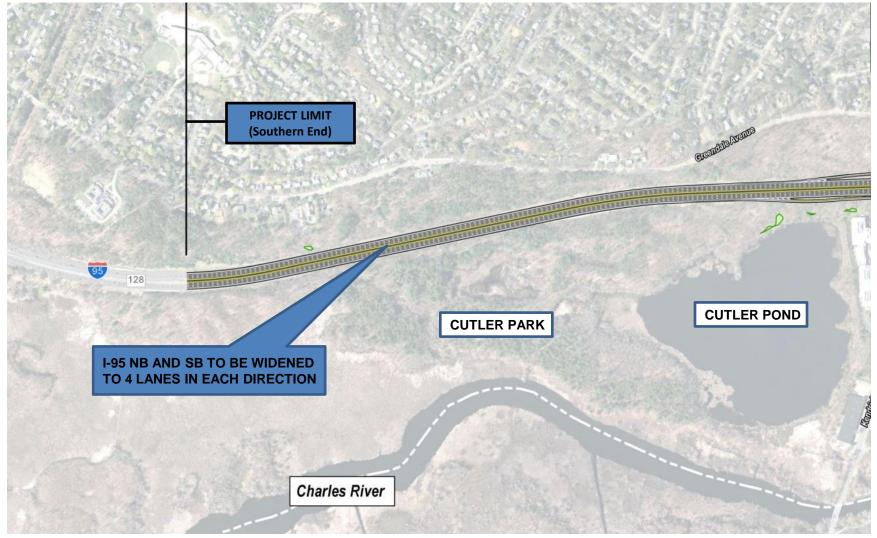
Project Components - II

- 7 new noise barriers
- Widen I-95 bridge over Central Avenue
- 4 new bridges:
 - Kendrick Street over I-95
 - Flyover ramp at the Kendrick Street interchange
 - Highland Avenue over Route 128
 - I-95 over Route 9.
- Remove disused RR
 bridge



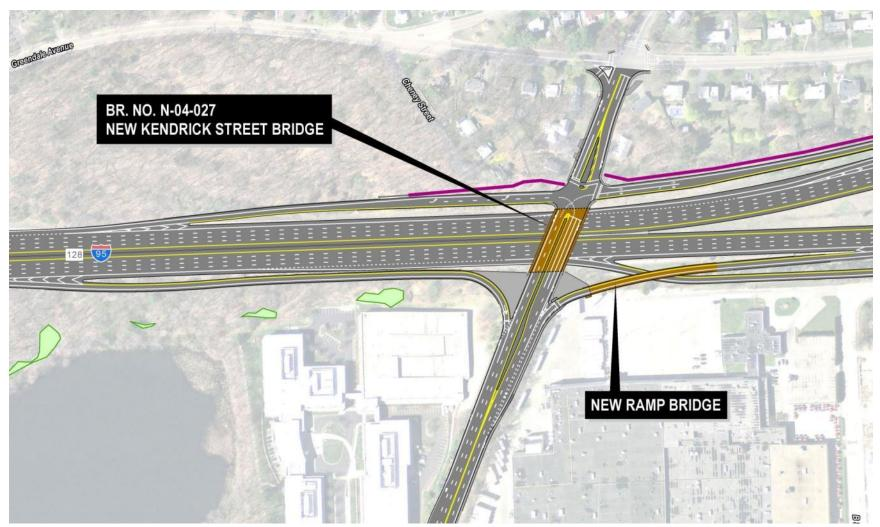


South Project Limit to Kendrick Street



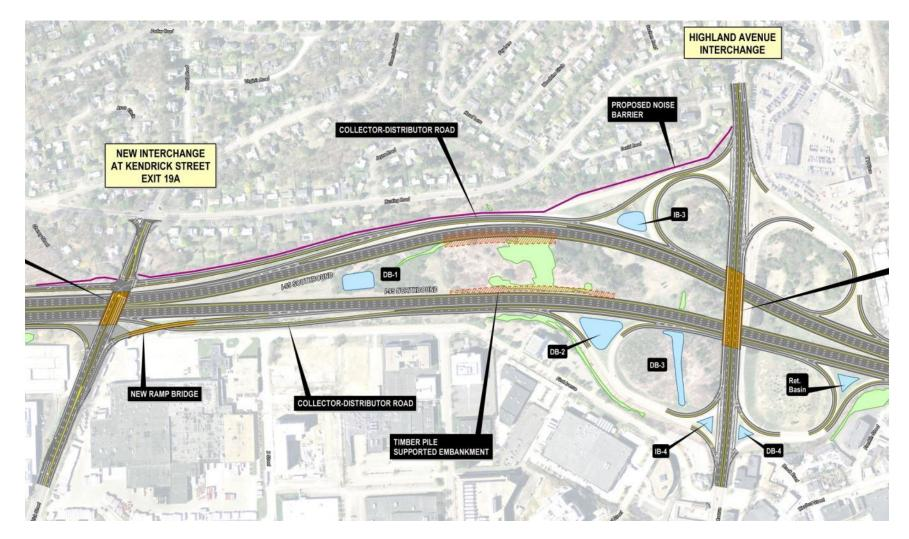


New Kendrick Street Interchange



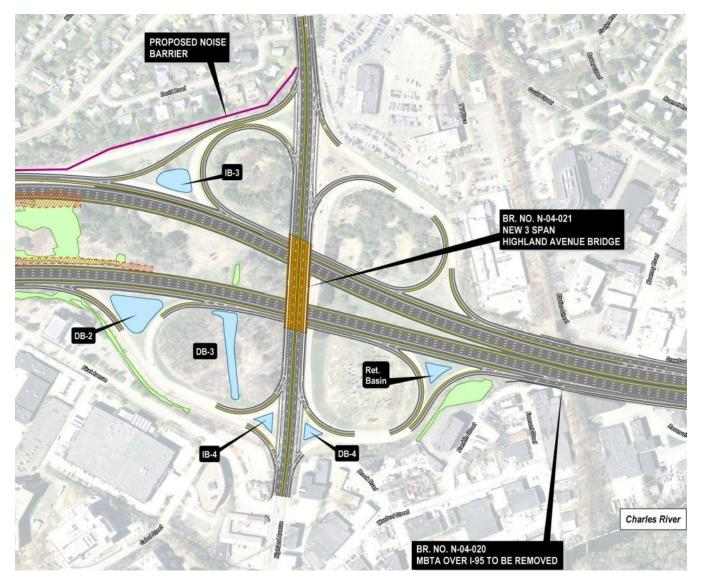


New C/D Roads Between Kendrick Street and Highland Avenue





Proposed Highland Avenue Interchange



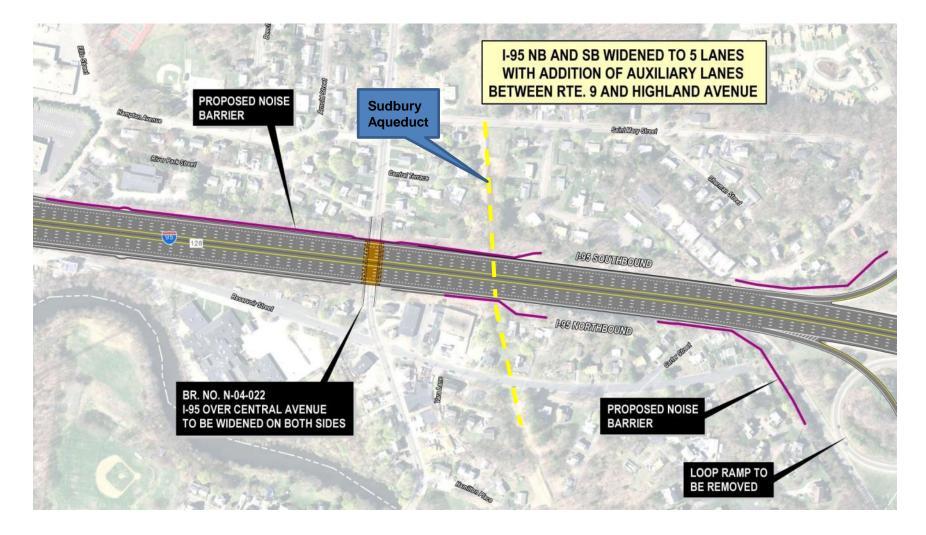


MBTA Railroad Bridge & Retaining Wall at 32 Fremont Street

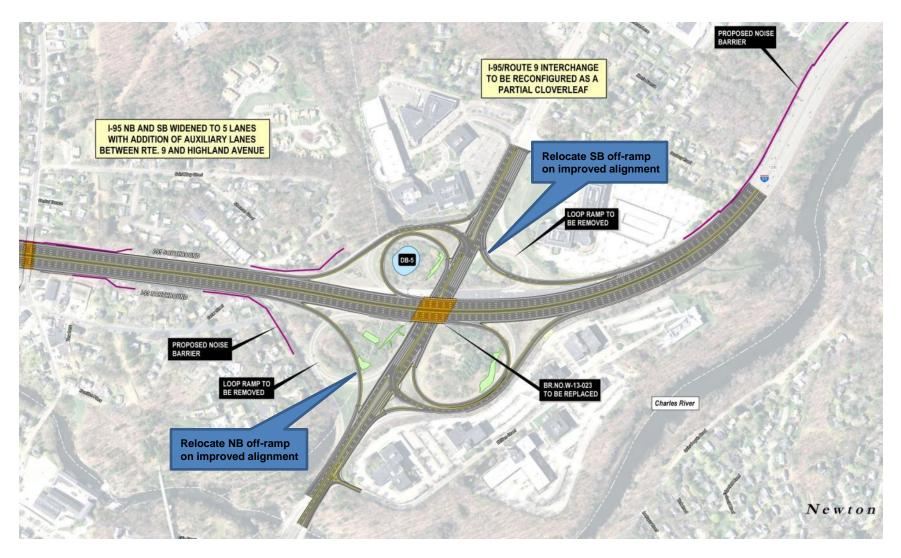




New Auxiliary Lanes Between Highland Avenue and Route 9



Reconfiguration of the Route 9 Interchange



Massachusetts Department of Transportation Highway Division



Current Work





Current Work I

- Ongoing night work to minimize traffic:
 - Stripping of Ioam (grass, dirt, etc.) on Route 128 median south of Kendrick Street
 - Construction of temporary cross-over lane
- At Kendrick Street Bridge:
 - Forming and pouring bridge components
 - Installation of walls
- At Highland Avenue Bridge:
 - Forming and pouring of bridge components
 - Installation of Verizon duct banks



Current Work II

- At Central Avenue Bridge:
 - Installation of mini-piles in the median
- At the Route 9/I-95 Interchange:
 - Installation of signal and power duct banks
 - Installation of drainage structures
 - Stripping loam
 - Widening of ramps from Route 9 to I-95

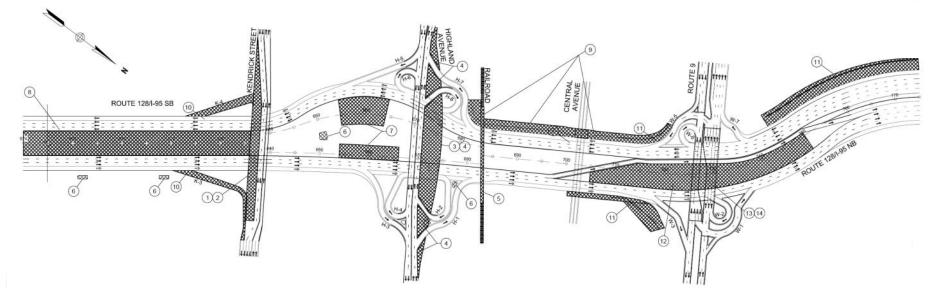


The View Ahead





Stage 2 Construction



October 2015 through October 2016



Stage 2: Key Characteristics

- At Kendrick Street:
 - Replacement of bridge's southern half
 - Begin construction of ramps to/from I-95
 - Maintain three travel lanes
- At Highland Avenue:
 - Shift traffic onto new bridge
 - Maintain four travel lanes
- At Route 9:
 - Construct median section of I-95 bridge
 - Construct retaining walls and ramps
 - Install new signals
- Project wide: begin installation of sound barrier



Overall Project Timeline

- Notice to Proceed: January, 2015
- Stage 1: January-October, 2015
- Stage 2: October, 2015-October, 2016
 - Anticipated completion at Kendrick Street: September, 2016
- Stage 3: October, 2016-November, 2017
- Stage 4: November, 2017-July, 2018
- Stage 5: July, 2018-April, 2019
 - Substantial complete: February, 2019









Question		Answer
What about morning traffic on Kendrick Street?		Looking at timings and loop detector functionality during week of 6/15
What about the cycling trail in Cutler State Reservation?		Some of the trail was built in the state highway layout. Local cyclists have been put in touch with DCR regarding reconstruction within the park
When will local road impacts wrap up?		By the end of 2016, remaining work on the project will be clustered on I-95 and Route 9 mainlines
What about bicycle accommodations on the Kendrick Street Bridge?		 Cycling accommodations will include: Signage instructing motorists to yield 5' bicycle lanes on the bridge Bicycle lanes done in highly reflective paint
When will the Route 9 interchange be signalized?		 Planned for summer 2015 Alternative under review by MassDOT which switches on signals after all ramp work is complete and ramps are in use (summer 2016)
6/18/2015 Leading the Nation in Transportation Excellence		



Staying Informed





Staying Informed

- www.massdot.state.ma.us/highway/Highl ightedProjects/NeedhamWellesleyI95Ad dALane
 - "Just google Needham Add-a-Lane"
- Sign up for weekly look ahead emails
- Contact:

Nathaniel Curtis 617-482-7080 x236 ncabral-curtis@hshassoc.com



Questions?